### LAND REFORM IN NAMIBIA

By
Karim Owolabi & Harry Tjipueja
Ministry of Lands, Resettlement &
Rehabilitation
Windhoek, Namibia

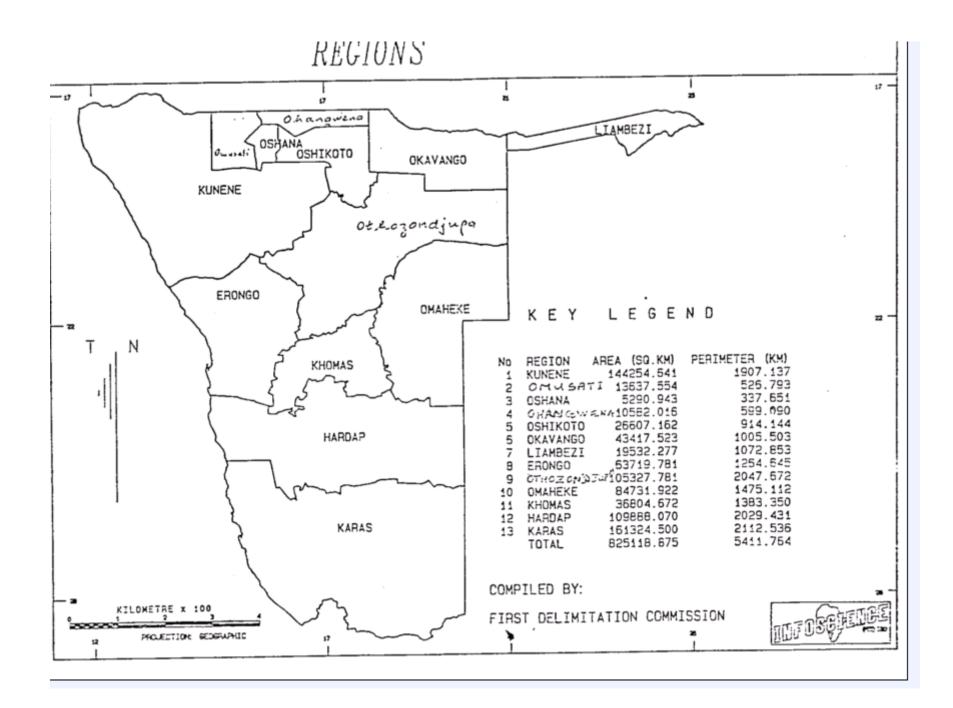
### **CONTENTS**

- Introduction
- A Bit of History
- Land Tenure System in Namibia
- The Land Question in Namibia
- Legal Framework for Land Reform
- Process of Land Acquisition
- The Role of the Surveyor in Land Reform
- Concluding Remarks

### **INTRODUCTION**



- \* Namibia is a vast country, covering 824,268 km<sup>2</sup> / 82 426 900 ha
  - \* total population is approximately 1,8 million people (2001 Census)



### A BIT OF HISTORY

- 1884 beginning of formal colonial rule by Germany
- 1892 8 concession companies acquired rights to virtually all the land utilised by pastoralist communities

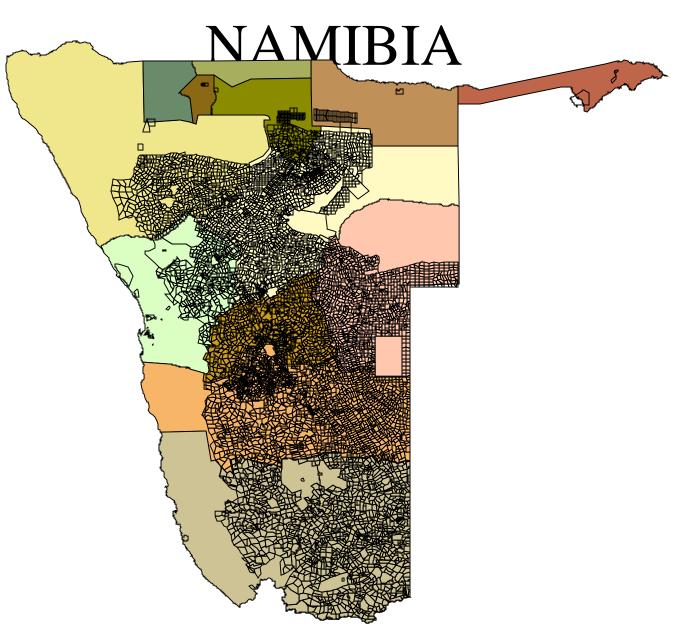
- . 1897 the acquisition of land by settlers started in all earnest.
- . 1902 By 1902 only 38% of the total land area remained in black hands.
  - . 1904 Herero war against the Germans due to rapid loss of land
- . 1906-1907 Enactment of laws empowering the German colonial authorities to expropriate nearly all land of the Herero and Nama

1945 – Takeover of the colony by the Union of South Africa and the continuation of the policy of establishment of white-owned farms

1952 – process of white-owned farms concluded. Total number of farms = 5214. Tribal homelands established in arid areas.

Today, Total Number of Commercial Farms >= 10 000

## MAP OF ALL FARMS IN



### **Size of Land by Type**

Size of Land by Type

Land Type	Stze (n Illon ia)	
Freehold (Commercial)		36.2
Communal Land		33.4

## Percent Size of Land by Type

PercentSize of Land by Type

Land Type	Stze (%)	
Free hold (Commercial)		
CommunalLand		4.1
Othes		15

## **Agriculturally Useable Land**



Agriculturally Usuable Land by Type

Land Type	Sizze (%)	
Free hold (Commercial)		57
Communal Land		43

### Land Tenure System in Namibia

- •Freehold (rural/commercial farming sector)
  - freehold (urban)
- •Customary land tenure (reserves/communal areas)
  - •Leasehold
  - •State land

# THE LAND QUESTION IN NAMIBA

- At independence, Government was determined to address the imbalances of the past, and was guided by two important principles:
- the Constitution of the Republic of Namibia; and
- \* the policy of national reconciliation.

### Article 16(1) of the Constitution stipulates

All persons shall have the right in any part of Namibia to acquire, own and dispose of all forms of immovable and moveable property individually or in association with others and to bequeath their property to their heirs or legatees...

In Article 16(2) provision is made for the expropriation of property in the public interest subject to the payment of just compensation

There are three broad strategies in use to address the land question in Namibia:

redistributive land reform;

the Affirmative Action Loan Scheme; and

the development of unutilized non-title or communal land.

# 3.1 Redistributive Land Reform

First and foremost, a National Conference on Land Reform was convened to address the Land Question in June/July 1991.

# Legal Framework for Land Reform

- National Land Policy
- Agricultural (Commercial) Land Reform Act, 1995 (Act #6 of 1995)
- National Land-Use Policy
- Land Tax Regulations
- Resettlement Policy
- Communal Land Act, Etc.

# Agricultural (Commercial) Land Reform Act

- Purpose of the Act:
  - To provide for the acquisition of agricultural land by the State for the purposes of land reform and for the allocation of such land to Namibian citizens who do not own or otherwise have the use of any or of adequate agricultural land,.....
    - LRAC
    - Policy of willing buyer willing seller
    - Preferent right to purchase agricultural land
      - Land Tribunal

## Process of Land Acquisition

- Offer of sale comes to the Ministry (preferent right)
- Assessment by Land Use Planners
- Accept or Reject
- Valuation by Valuer General
- LRAC
- Price Negotiation with Farmer
- Purchase
- Allotment Plans by Land Use Planners
- Subdivision Surveys
- Lease Agreement Registration Deeds Office

#### APPROVED 2 9 307 2002

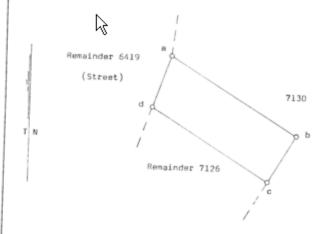
#### No. A 446/2002

#### SURVEYOR-GENERAL

Metres DIRECT		ANGLES OF DIRECTION	CO-ORDINATES System 22/17	DESIG.
ab bc cd da	29,93 11,00 27,72 11,10	301 29 30 31 29 30 121 44 30 200 02 40	a - 8 197,38 + 59 773,18 b - 8 222,90 + 59 788,81 c - 8 217,15 + 59 798,19 d - 8 193,58 + 59 783,61	7126b 8156b
			△ - 10 489,68 + 60 272,26 △ - 8 215,71 + 60 048,58	

#### DESCRIPTION OF BEACONS

a,c,d...16 mm Round iron peg. b......Not beaconed.



SCALE 1: 500

The figure a b c d

represents 315 square metres

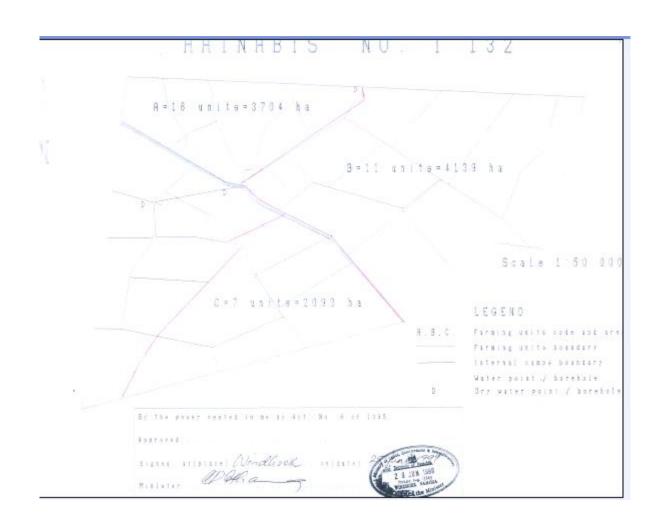
of land, being

ERF 8156 (a portion of Erf 7126) WINDHOEK EXTENSION 6 situate in the Municipal Area of Windhoek

Registration Division K

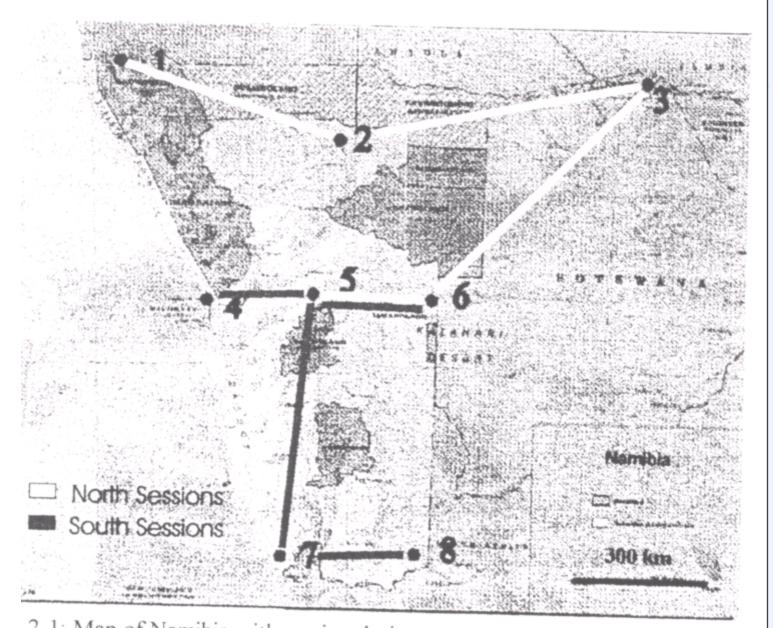
Surveyed in April 2002

This diagram is ann	exed to No.	The original diagram is No. A 876/90	S.R. No. E. 120/2002 Gen. Plan No.
dated		Transfer	Noting Plan MG-SAA/Y4
		No.T.8458/94	File No. WHK 43
	hadaa to t		Lat.



# The Role of the Surveyor in Land Reform

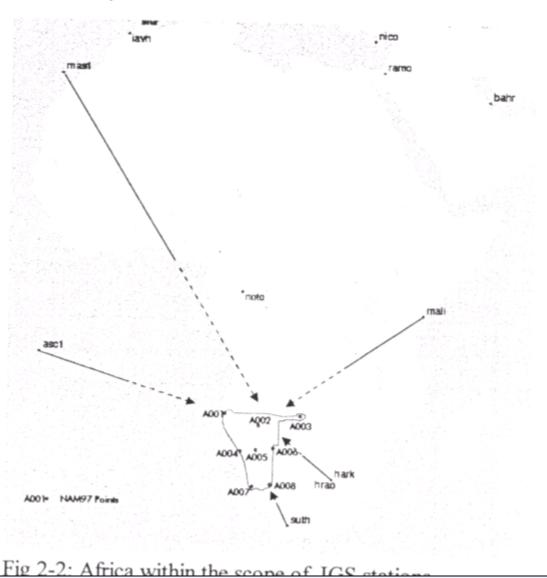
- Build geo-spatial database of all farms
- Build attribute database (Deeds Office)
- Link into Cadastral Information System
- National Reference Geodetic Framework

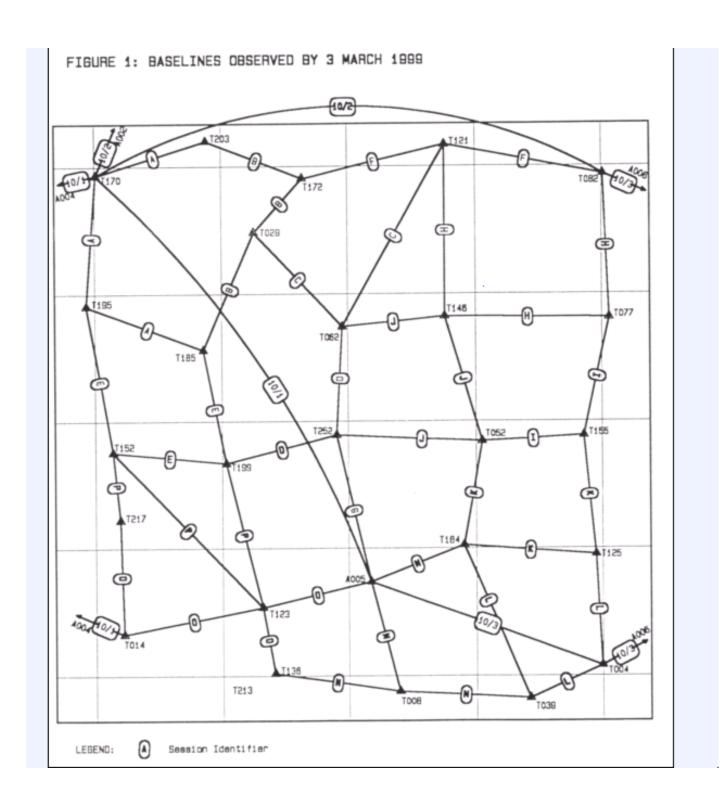



2-1: Map of Namibia with session design

#### Z.4 I OICEU NEIWORK

## 2.4.1 IGS Stations (IGS= International GPS Service for Geodynamics)







## Concluding Remarks

- 9 million ha of Agric Land would be required for the process (1999)
- So far, 113 farms bought so far amounting to 808 784 ha
- Willing seller willing buyer strategy not working as desired
- There is clamour among the general populace to expropriate farms with just compensation in order to speed up the process